Santa Fe



Third District Plains Division Bulletin 8

Trackage Diagrams

July 1, 1980

Prepared by David W. Moore
Information from ATSF Car Location Identity Codes (CLIC)

CLIC Instructions – This booklet contains instructions and maps for Car Location Identity Code (CLIC).

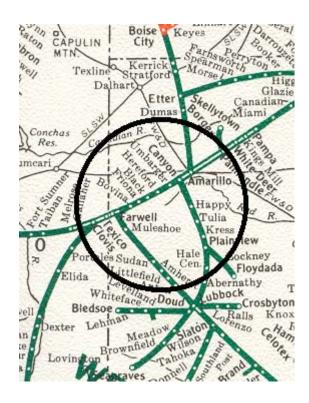
Maps are not drawn to scale and are to be used only as a guide to locating customer and yard tracks and the numbers assigned to them. The geographical area covered in this booklet is divided into zones. Each zone has designated tracks and/or industries within its boundary.

A CLIC number will consist of six digits. The first two digits designate the zone, the second two digits indicate the track number within the zone, the last two digits represent the actual spot along the track.

All switch targets or stands have been painted with a combination of the zone and track number. Spot numbers have been painted on doors, docks, buildings, gates, etc., wherever possible.

Index of maps. Click on the link to go to that map.

Zone 37 Page 2 – Umbarger
Zone 37 Page 4 – Dawn
Zone 37 Page 6 – Joel
Zone 37 Page 8 – Hereford Sheet 1
Zone 37 Page 10 – Hereford Sheet 2
Zone 37 Page 12 – Hereford Sheet 3
Zone 37 Page 14 – Hereford Sheet 4
Zone 37 Page 16 – Summerfield Sheet 1
Zone 37 Page 18 – Summerfield Sheet 1
Zone 38 Page 20 – Black
Zone 38 Page 22 – Friona
Zone 38 Page 24 – Parmerton
Zone 38 Page 26 – Bovina
Zone 38 Page 28 – Wilsey
Zone 38 Page 30 – Farwell / Texico

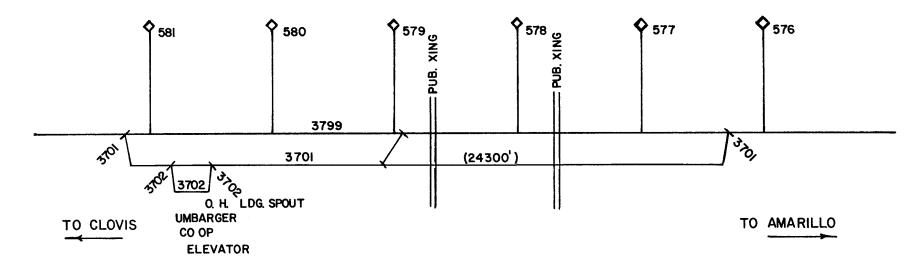


ZONE 37 (UMBARGER, TX 16153) THIRD DISTRICT

379900 UMBARGER MAIN TRACK 370100 UMBARGER SIDING (24300 FT) 370200 UMBARGER ELEVATOR TRACK 01 UMBARGER COOP ELEVATOR

O.H.SPOUT (GRAIN LOADING)

PAGE ONE



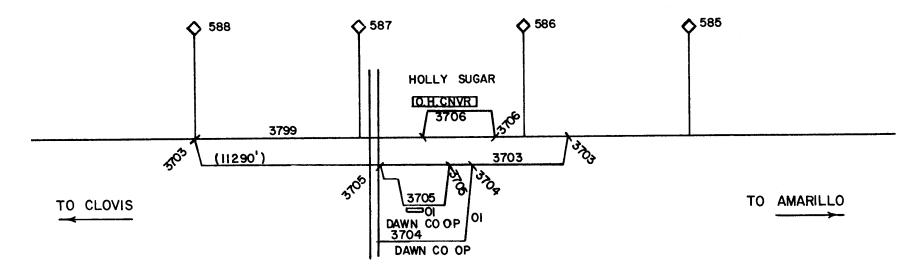
UMBARGER

ZONE 37 PAGE 2

ZONE 37 (DAWN, TX 16459) THIRD DISTRICT

379900	DAWN	MAIN TRACK	
370300	DAWN	SIDING (41290 FT)	
370400		COOP SPUR	
0 1		COOP ELEVATOR	O.H.SPOUT
370500		ELEVATOR TRACK	
01		COOP ELEVATOR	O.H.SPOUT
370600		BEET TRACK	
0 1	DAUN	HOLLY SUGAR CO	O.H.AUGER

PAGE 3

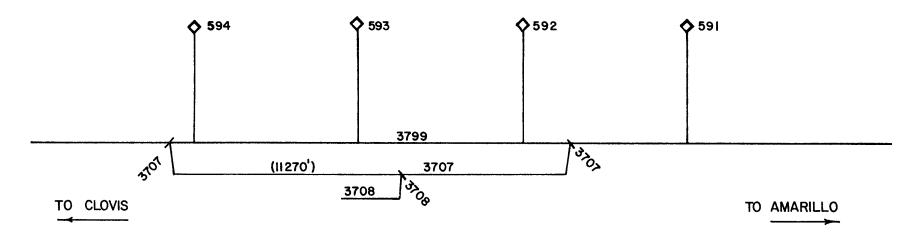


DAWN ZONE 37 PAGE 4

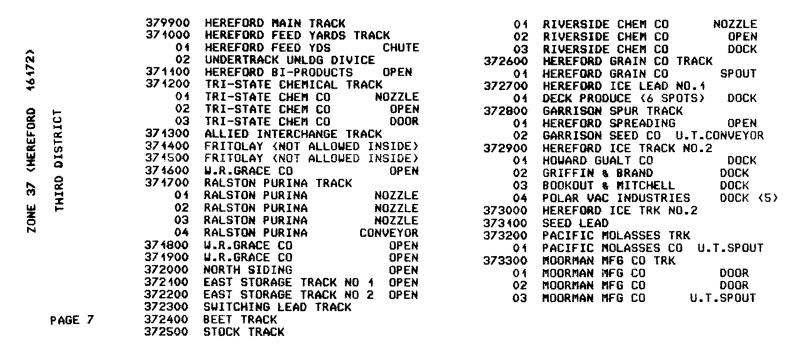
ZONE 37 (JOEL, TX 16166) THIRD DISTRICT

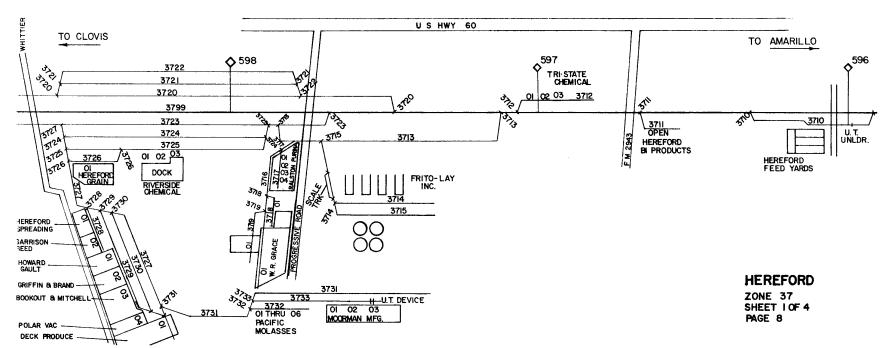
379900 JOEL MAIN TRACK 370700 JOEL SIDING (14270 FT) 370800 JOEL HOUSE TRACK

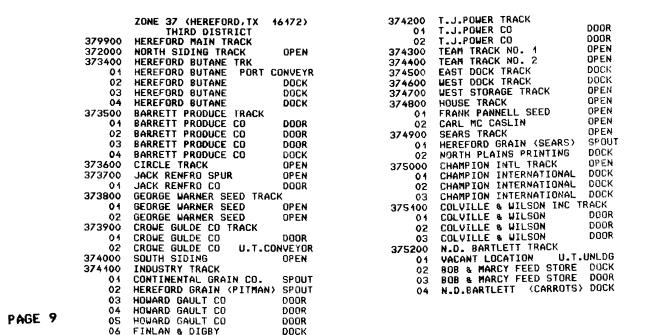
PAGE 5

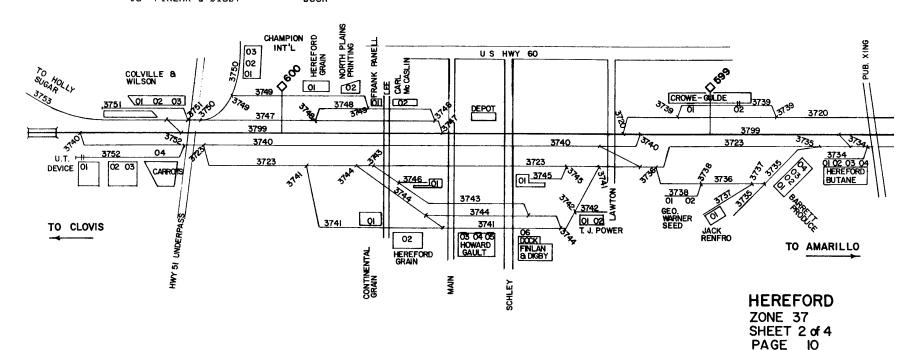


JOEL ZONE 37 PAGE 6



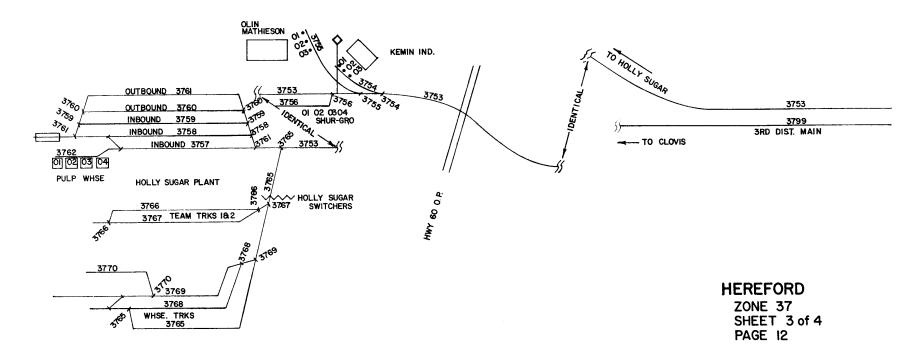




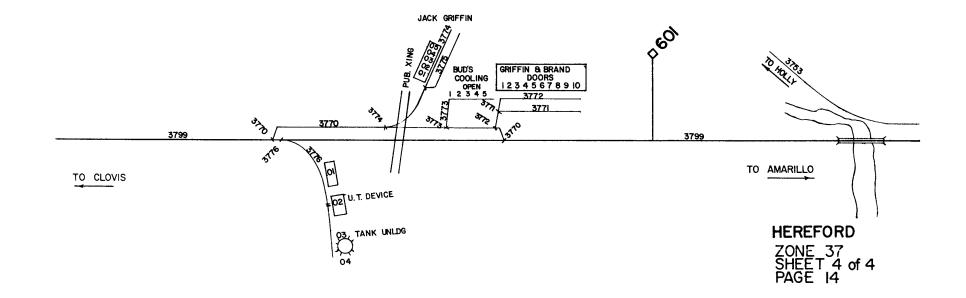


375300 375400 04 02 03 375500 04 02 03 375600 04	ZONE 37 (HEREFORD.TX 16172) THIRD DISTRICT HOLLY SUGAR PLANT LEAD TRACK KEMIN INDUSTRIES TRACK KEMIN INDUSTRIES CO U.T.DEVICE KEMIN INDUSTRIES CO U.T.DEVICE KEMIN INDUSTRIES CO U.T.DEVICE OLIN MATHIESON CO TRACK OLIN MATHIESON CO U.T.DEVICE OLIN MATHIESON CO U.T.DEVICE OLIN MATHIESON CO U.T.DEVICE SHUR-GRO FERTILIZER TRACK SHUR-GRO FERTILIZER U.T.DEVICE	375700 375800 375900 376000 376400 376200 04 02 03 04 376500 376600 376700 376900 376900	HOLLY SUGAR INBOUND NO.1 TRACK HOLLY SUGAR INBOUND NO.2 TRACK HOLLY SUGAR INBOUND NO.3 TRACK HOLLY SUGAR OUTBOUNDNO.4 TRACK HOLLY SUGAR OUTBOUNDNO.5 TRACK HOLLY PULP WHSE TRACK OPEN HOLLY PULP WHSE DOOR HOLLY PULP WHSE DOOR HOLLY PULP WHSE DOOR HOLLY PULP WHSE DOOR HOLLY PULP WHSE NO.1 HOLLY SUGAR PLANT WHSE NO.1 HOLLY SUGAR PLANT TEAM NO.2 HOLLY SUGAR PLANT WHSE NO.2 HOLLY SUGAR PLANT WHSE NO.2 HOLLY SUGAR PLANT WHSE NO.3 HOLLY SUGAR PLANT WHSE NO.3
		377000	HOLLY SUGAR PLANT WHSE NO.4
02 03 04	SHUR-GRO FERTILIZER LIQ UNLDG SHUR-GRO FERTILIZER OPEN SHUR-GRO FERTILIZER OPEN		

PAGE 11

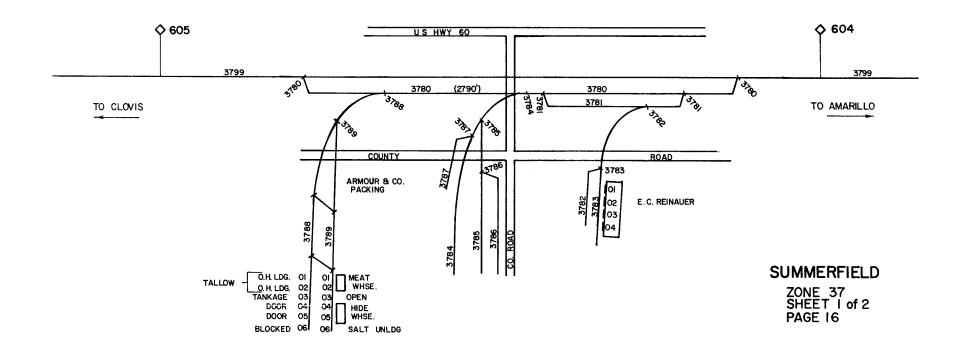


		ZONE 37 (HEREFORE THIRD DISTRIC		377300 01	BUD'S COOLING CORP TRACK BUD'S COOLING CORP OPEN
PAGE 13	377000 377100 01 02 03 04 05 06 07 08 09 10 377200 01 02 03 04 05 06 07	GRIFFIN & BRAND	TRACK NO.1 DOOR DOOR DOOR DOOR DOOR DOOR DOOR DOO	04 02 03 04 05 377400 01 02 03 04 05 377500 04 05 377600 04 05 377600	BUD'S COULING CORP OPEN BUD'S COOLING CORP OPEN BUD'S COOLING CORP OPEN BUD'S COOLING CORP OPEN JACK GRIFFIN SPUR NO. 1 JACK GRIFFIN CO DOOR JACK GRIFFIN CO TRACK TIDE CHEMICAL CO WHSE DOOR TIDE CHEMICAL CO TANK UNLDG
	10	GRIFFIN & BRAND	DOOR		



ZONE 37 (SUMMERFIELD 46180) THIRD DISTRICT

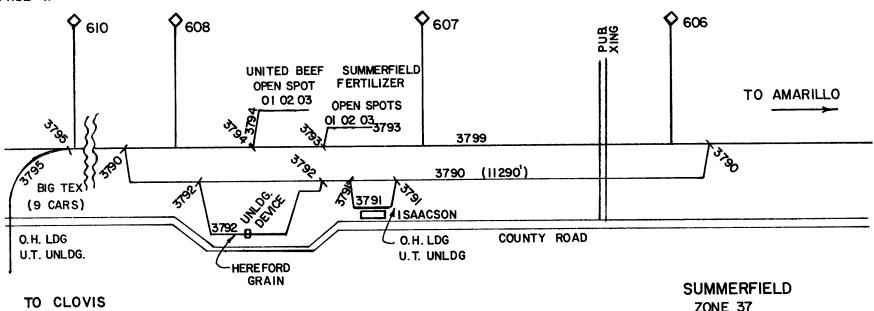
379900 378000 378400 378200 04 02 03 04 378300 01 02 03 04 378400 378500 378600 378600	SUMMERFIELD MAIN TRACK ARMOUR RUN-A-ROUND TRK NO. 1 ARMOUR RUN-A-ROUND TRK NO. 2 E.C. REINAUER TRACK NO. 1 E.C. REINAUER CO DOOR E.C. REINAUER CO DOOR E.C. REINAUER CO DOOR E.C. REINAUER CO DOOR E.C. REINAUER TRACK NO. 2 E.C. REINAUER CO DOOR ARMOUR TOFC TRACK NO. 1 ARMOUR TOFC TRACK NO. 3 ARMOUR ICE TRACK	378800 04 02 03 04 05 06 378900 01 02 03 04 05	ARMOUR & CO ARMOUR & CO ARMOUR & CO ARMOUR & CO ARMOUR & CO	O.H.TALLOW LDG DRY TANKGE LDG DOOR DOOR BLOCKED NO USE PACKING TRK NO2
--	---	--	---	---



ZONE 37 (SUMMERFIELD 16480) THIRD DISTRICT

379900 379000	SUMMERFIELD MAIN TRACK SUMMERFIELD SIDING AT MP 606	
377000	SUMMERFIELD BEET TRACK	
01	ISSACSON INC	U.T.DEVICE
02	ISSACSON INC	OVERHD LDG
379200	HEREFORD GRAIN CO TRACK	
04	HEREFORD GRAIN CO	U.T.DEVICE
02	HEREFORD GRAIN CO	OVERHD LDG
379300	SUMMERFIELD FERTILIZER CO TRK	
01	SUMMERFIELD FERTILIZER CO	OPEN
02	SUMMERFIELD FERTILIZER CO	OPEN
03	SUMMERFIELD FERTILIZER CO	OPEN
379400	UNITED BEEF CO TRACK	
0.1	UNITED BEEF CO	OPEN
02	UNITED BEEF CO	OPEN
03	UNITED BEEF CO	OPEN
379500	BIG-TEX CATTLE & GRAIN CO TRAC	K
01	BIG-TEX CATTLE & GRAIN	U.T.DEVICE
02	BIG-TEX CATTLE & GRAIN	OVERHD LDG

PAGE 17

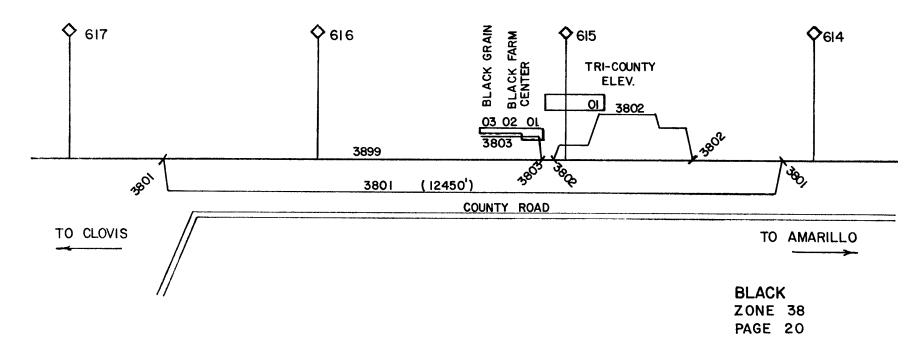


ZONE 37 SHEET 2 of 2 PAGE 18

ZONE 38 (BLACK, TX 16187) THIRD DISTRICT

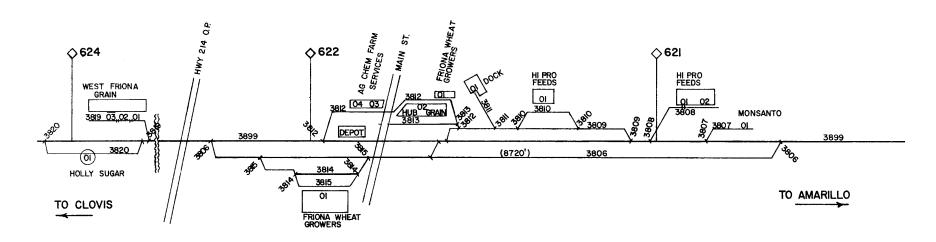
389900	BLACK MAIN TRACK	
380 100	BLACK SIDING (12450 FT)	
380200	BLACK ELEVATOR TRACK	
01		O.H.SPOUT
380300	BLACK GRAIN TRACK	
01	BLACK FARM CENTER	U.T.AUGER
02	BLACK FARM CENTER	O.H.PUMP
03	BLACK GRAIN CO	O.H.SPOUT

PAGE 19



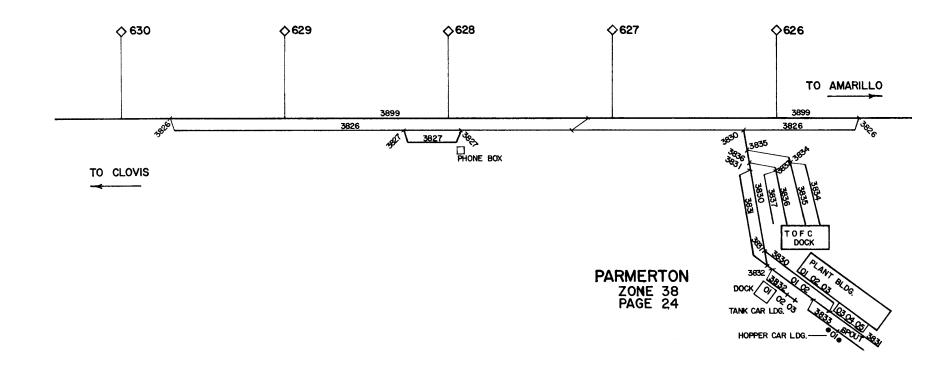
ZONE 38 (FRIONA, TX 16194) THIRD DISTRICT

PAGE 21	389900 380600 380700 01 380800 01 02 380900 381000 01 381100 01 381200 01 02 03	FRIONA MAIN TRACK FRIONA SIDING (8720 FT) FRIONA MONSANTO TRACK MONSANTO CO U.T.DEVICE FRIONA HI-PRO FEED TRACK HI-PRO FEED CO U.T.DEVICE HI-PRO FEED CO DOOR FRIONA STOCK TRACK FRIONA NEFF TRACK HI-PRO FEED CO OPEN FRIONA DOCK TRACK FRIONA DOCK TRACK FRIONA DOCK UNLOADING DOCK FRIONA NORTH ELEVATOR TRACK FRIONA WHEAT GROWERS O.H.SPOUT HUB GRAIN CO O.H.SPOUT FARM SERVICE OPEN AG-CHEM CO OPEN	381300 01 381400 381500 01 381900 01 02 03 382000 01	FRIUNA HOUSE TRACK HUB GRAIN CO O.H.SPOUT FRIONA NO. 1 TRACK FRIONA NO. 2 TRACK FRIONA WHEAT GROWERS O.H.SPOUT FRIONA GRAIN TRACK MP 624 WEST FRIONA GRAIN CO U.T.DEVICE WEST FRIONA GRAIN CO U.T.DEVICE WEST FRIONA GRAIN CO O.H.SPOUT FRIONA HOLLY BEET TRACK HOLLY SUGAR CORP O.H.DUMP
---------	--	---	--	---



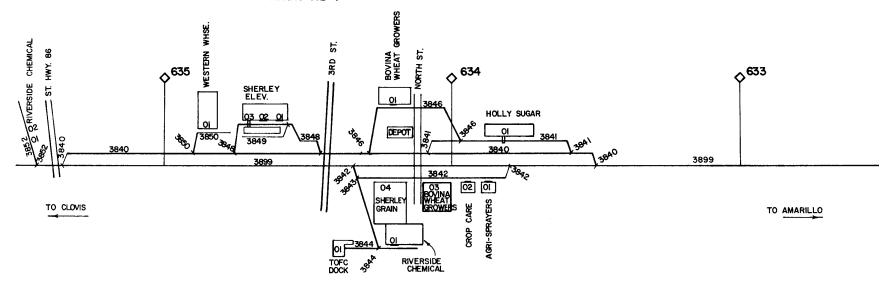
ZONE 38 (PARMERTON, TX 16201) THIRD DISTRICT

389900 382400 382700 383000 00 00 383400 00 00 00 00 00 00 00 00 00 00 00 00	PARMERTON SIDING PARMERTON ELEVATOR TRACK MISSOURI BEEF TRACK NO.1 MISSOURI BEEF MISSOURI BEEF MISSOURI BEEF MISSOURI BEEF TRACK NO.2 MISSOURI BEEF (TANKCARS) MISSOURI BEEF (TANKCARS) MISSOURI BEEF MISSOURI BEEF		MISSOURI BEEF WAREHOUSE TRACK MISSOURI BEEF WAREHOUSE DOCK MISSOURI BEEF (TANKCARS) NOZZLE MISSOURI BEEF (TANKCARS) NOZZLE MISSOURI BEEF TANKAGE TRACK MISSOURI BEEF (HOPPERS)OH.SPOUT PARMERTON TOFC TRACK NO.4 PARMERTON TOFC TRACK NO.2 PARMERTON TOFC TRACK NO.3 PARMERTON ICE TRACK
PAGE 23 OS	MISSOURI BEEF	DOOR	



ZONE 38 (BOVINA,TX 16207) THIRD DISTRICT

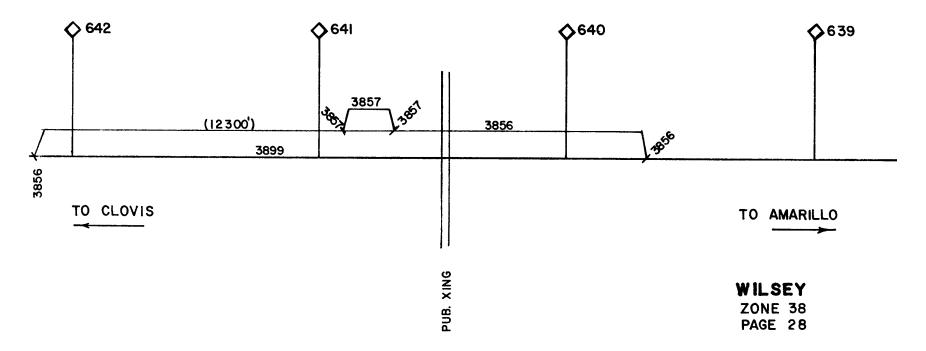
PAGE 25	389900 384000 384100 01 384200 01 02 03 04 384300 01 384400 01 384600	BOVINA MAIN TRACK BOVINA SIDING (8660 FT) BOVINA HOLLY TRACK HOLLY SUGAR LDG O.H.CONVEYOR BOVINA STOCK TRACK AGRI SPRAYER INC LIQ FERT CROP CARE (OLD DOCK) LIQ FERT BOVINA WHEAT GROWERS O.H.SPOUT SHERLEY GRAIN CO O.H.SPOUT BOVINA GULF SPUR TRACK 6 RIVERSIDE CHEM CO U.T.UNLDG BOVINA DOCK TRACK BOVINA TOFC DOCK DOCK BOVINA HOUSE TRACK NO 2 BOVINA WHEAT GROWERS O.H.SPOUT	01 02 03 384900 385000 01 385200 01 02	SHERLEY ELEVATOR CO SHERLEY ELEVATOR CO SHERLEY ELEVATOR CO BOVINA SHERLEY SPUR BOVINA COTTON SPUR WESTERN WHSE CO. RIVERSIDE WEST SPUR RIVERSIDE CHEM CO RIVERSIDE CHEM CO	O.H.SPOUT O.H.SPOUT U.T. PIT TRACK OPEN DOCK LIQ FERT U.T.CONVR
PHUE 25	364800	BOVINA SHERLEY TRACK NO 7			



ZONE 38 (WILSEY, TX 16214) THIRD DISTRICT

389900 WILSEY MAIN TRACK 385600 WILSEY SIDING (12300 FT) 385700 WILSEY HOUSE TRACK

PAGE 27



ZONE 38 (TEXICO 46220) THIRD DISTRICT

			387200	TEXICO INDUSTRY TRACK 7
	429900	TEXICO 4TH DIST MAIN TRACK		BARNETT DIL CO OPEN
	389800	TEXICO 3RD DIST SOUTH MAIN	Ŏ2	TEXACO INC WHSE DOCK
	389900	TEXTOO OND DIG! GOOTH HATE	03	WORLEY MILLS INC O.H.SPOUT
	386000	TEXICO 3RD DIST NORTH MAIN TIDE PRODUCTS SPUR	04	WORLEY MILLS INC U.T. PIT
		TIDE PRODUCTS SPUK	04	
	01	TIDE PRODUCTS (FERT) U.T.PIT		KELLY GREEN SEEDS O.H.AUGER
	02	TIDE PRODUCTS TANK UNLD	387500	TEXICO SLATON SIDN'N(7220 FT)
	386 100	TEXICO NORTH STORAGE(9789 FT)	387600	TEXICO SHERLEY ANDERSON SPUR
	01	HELTON OIL CO WHSE U.C.AUGER	01	WILLIAMS FERTILIZER U.C.AUGER
	386200	TEXICO DIRT DOCK TRACK	02	SHERLEY ANDERSON INC OH. SPOUT
	04	TEXICO DIRT DOCK DOCK	387700	TEXICO HOUSE NO.9 TRACK
	386300	TEXICO GOLDEN WEST SPUR	387800	TEXICO STOCK NO.8 TRACK
	01	GOLDEN WEST ELEVATOR OH SPOUT	388000	HOLLY SUGAR SPUR 23 (MP 653)
	386600	TEXICO EAST LEG WYE NO 45	04	HOLLY SUGAR CO O.H.CONVEYOR
	386800	TEXICO LOONIX SPUR	02	FAB STEEL OF CLOVIS OPEN
	01	LOOMIX INC TANK UNLDG	420400	SHERLEY ANDERSON PITMAN TRACK
	387000	TEXICO GIFFORD HILL SPUR	04	SHER/AND'SON/PITMAN OH.SPOUT
	04	HIGH PLAINS FERTZ U.C.AUGER	02	SHER/AND'SON/PITMAN UT.AUGER
	02	INTERSTATE FERTZ U.C.AUGER		
PAGE 29	387 100	TEXICO TEAM TRACK NO. 17		

